

CHERBO

Flamanville

AIXM/WXXM Users Conference - May 2010

Luciad implementation of AIXM 5.1 and Digital NOTAM integrated into Lockheed Martin's FltWinds

Mourad Trabelsi Customer Service Manager



Overview

- Luciad Introduction
- Luciad AIXM & WXXM in use
- Lockheed Martin FltWinds 2
- Demonstration
- Questions







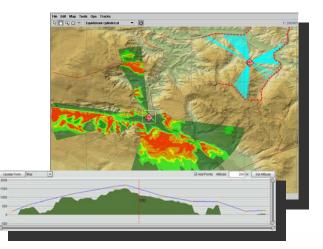


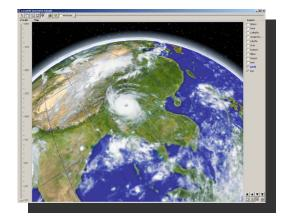
Luciad Introduction


- Who is Luciad?
- Who are Luciad customers?
- What does Luciad offer?

Who is Luciad?

Specialized in high-performance visualization for situational awareness applications in Aviation, Defense, and, Security









high performance visualization

Who are our customers?

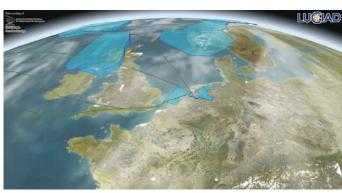




LUCIAD MAP

Base software platform for situational awareness application development

- High performance visualization
- Open, object-oriented architecture
- Flexible modular structure



- Specialized functionality for rapid application development
 - Real-time, Terrain analysis, Symbology, 3D, Graphs & Path planning
- Interoperable
 - 30+ aviation & defense formats supported
 - Web enabled
 - Standards Compliant, comprehensive database support
- Lucy
 - High-level application component all LuciadMap functionality in one integrated, configurable application









Luciad AIXM & WXXM in use

02

Products

Projects

Luciad AIXM & WXXM support

Goal

- Allow easy development of applications using the full power of ALXM and WXXM
- Take away complexity Leave in flexibility
 - 3000+ Schema elements
 - XPath / XLink resolution
 - Extensions
 - Temporality
 - High performance visualization



LuciadMap 10.0 – AIXM & WXXM support

- Full AIXM 5.0 & 5.1 support
 - Including ISO 19115 Metadata
- Prototype of WXXM 1.1.1
- Decoding, editing, encoding
- Fully integrated in LuciadMap toolkit
 - Easy to program applications on top of API
 - Integrates with 2D, 3D, OGC Web services, …
- Visualization according to ICAO symbology
- Full temporality support (Digital NOTAM)
- Support for AIXM & WXXM extensions (SUA)



Projects using Luciad AIXM & WXXM

- FAA Special Use Airspaces
 - Airspace editing in AIXM 5
- FAA Airport GIS

- Eurocontrol Skyview 2
 - Will integrate AIXM 5 data

OGC OWS-7

- Electronic Flight Bag client based on LuciadMap
- Use of AIXM & WXXM in an OGC web services environment











Lockheed Martin FltWinds 2

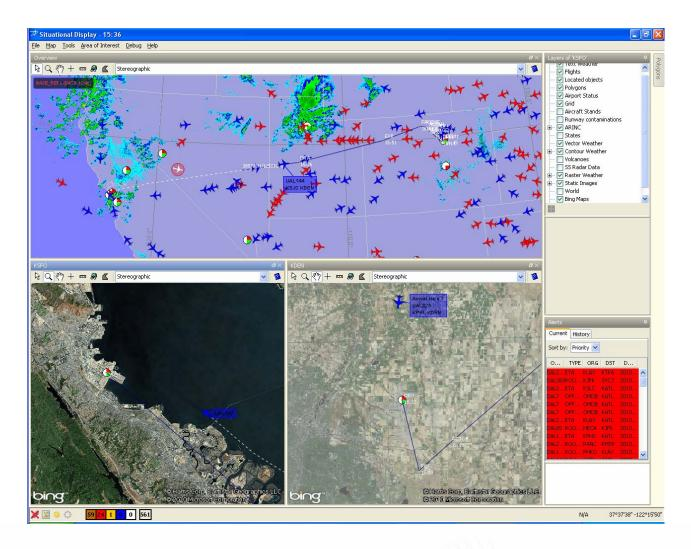
03

Overview

Architecture

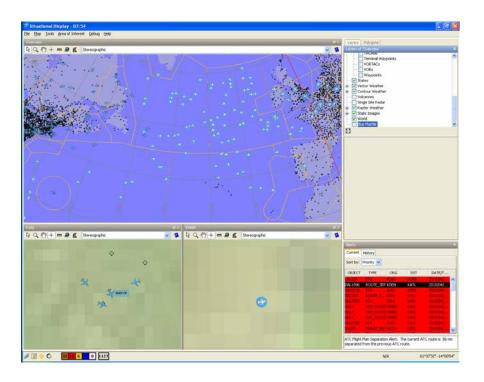
Digital SNOWTAM Trial integration

Lockheed Martin FltWinds





FltWinds Situational Display



- Multi-map
- Integrates many data sources
 - Flight data (ASDI)
 - Weather Products
 - Nav database



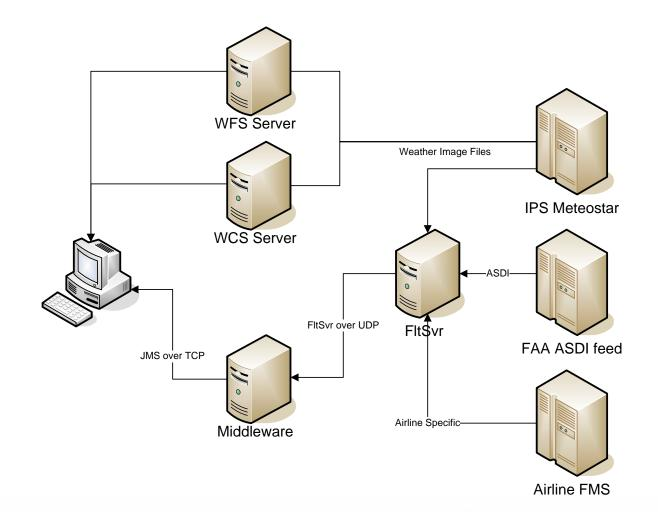
FltWinds Flight List

Note Lists	Third Details								
idet List: Gobal 🤟 Edit	DAL33								
woute Flights [147] Sort by: [[7A 💌	Summary Flight Plan We	ather Puel Shorthor A	CARS Rev Date						
DAL712-28 KLAX KJPK 5:09:35 Time: +0:11 🛅 🦰	Identification								
129 E: 09:24 Fuel:	Calsign: DAL33					Desk:			
8752/Q	Tal Number:			876330		First 20:			
DAL649-20 POLM R3AA 5:09:27 Time: +0:01 D	The realizer :			an month		ree as			
8752/0	Satur								
UAL158-28 KSPO KORD 5:09:36 Time: +0:10	Last Update: 07:53		Althude:	PL 300		Alert State:			
E: 09:26 Fuel:	Last Msg Type: TZ		Speed: 140 kn		Fuel Status:				
H(8772/Q	Position: 49:57:00 N 067:37:00 W		EROPIETOP	EROPIETOP		GDP Status:			
UAL932-25 KIAO EDDF 5:09:36 Time: +0:09									
8772/Q	Rytz Ran								
DAL33-27 0342 K3FK 5:09:38 Time: +0.09	Departure Airport: O3AI		Gates		Alter	ate Arport:			
E: 09:29 Fuel:	Destination Airport: KOPK		Gete:		Diversi		sion Arport:		
8763/Q	Barris			-					
NLM602-27 KLAX EHAM \$: 09:29 Time: +0:00	Doors	Out	Taxi	Off	On	In		Doors	
E744/0	Current:				2010/04/28 09:29E	2010/04/28	09:24E		
0/41383-28 K3PK 5YCJ 5: 12:28 Time: +2:58	Edit Current								
12235125 CPK 51CJ 5:1225 IME: +256 1	7,0:								
8792/Q	ALC	2010/04/27 20:53		2010/04/27 21:08	2010/04/28 09:38	2010/04/28	02-43		
DAL734-28 KLAS KJPK 5: 09:38 Time: +0:04 📘				20 Million Par 2 2 100	201000 100 09:30	101000110 UP 10			
E: 09:34 Puel:	Plan:								
6752/Q	Orig:								
DAL0943-20 KLAX KOKC St 00:49 Time: -0:45	Route Name Route Text Speed Aktude ETE Distance								
A319/Q	Ourset ATC OIAL / Str42ND5954W, BAREF, Y		CAM NON DONE KINK		453 80	FL 380	12:30	5.147 nm	
DAL146-28 SCEL KATL 5:09:36 Time: +0:00	Takeoff ATC		10-1-10-10-10-10-10-10-10-10-10-10-10-10						
E:09:36 Fuel:					453 kn	PL 300	12:50	5,147 nm	
H/BORE2/Q	Frevious 2		2.9023.001		2.2-4	1 0.0	100		
UAL126-28 KLAX KORD 5: 09 Right dick on this lat for op	tions urrent Airline Original 03ALJ.10	P. YBC. BAREE. YSC. CAM. IN	21.5QN5.KTFC		45330	FL 380	12:30	5.147 nm	
E: 09:36 Puel:	when whether	in the second second second second	enterios 6		1450 40	1000	14.00	Sector rest	
UAL30-28 KPHC KORD 5:09:49 Tate: +0:13									
(140) E: 09:36 Fuel:									
A319/Q									
UNITED AN ALL COMPLETION OF THE OTHER DESIGNATION									
edeparture Flights [76] Sort by: Callsign ⊻									
DAL11-28 EGOX KATL 5:07:54 Time: +0:00	Fuel Pan								
	Waypoint Name Lat/Lon Althude				Tane	Puel Remaining			
D4L15-28 EDDF KATL 5: 07:47 Time: +0:00									
04415-20 EDDP 1441 510747 Telet 4000 [
DAL25-20 EDOL KATL 5: 07:17 Time: +0:00									
E: 07:17 Fuel									
DAL54-28 KATL DALL 5:03:51 Time: +0:00									
IIII) lerowar ege									

- Detailed flight information
- Weather reports
- Flight planner interaction
- Fuel consumption reports
- ACARS messaging

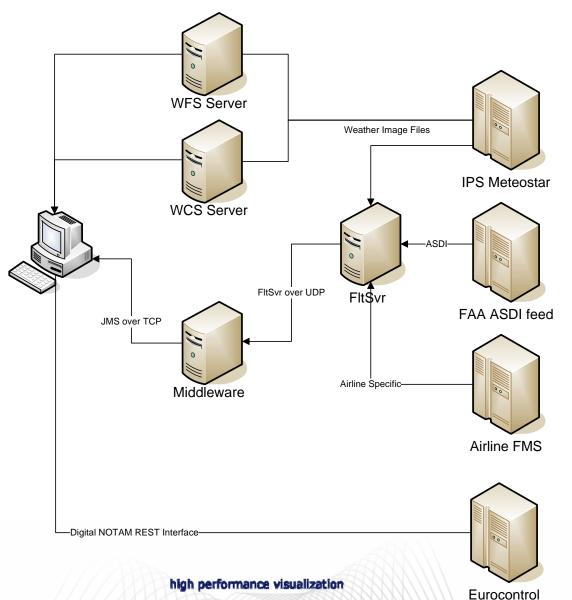


Architecture





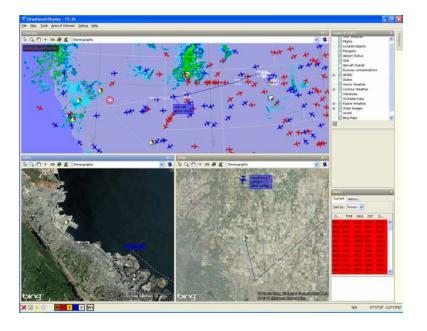
Digital NOTAM Integration











'J4

Lockheed Martin FltWinds 2 Demonstration





Q&A

05

What products does Luciad offer?

LuciadMap

- LuciadMap Foundation
- LuciadMap Specialized Packages
 - Lucy
 - Web Services Suite
 - Terrain Analysis
 - ...
- Luciad Earth Enterprise
- Luciad LightSpeed
- ATCPlayback



LUCIAD EARTH ENTERPRISE

LUCIAD LIGHTSPEED"

LUCIAD ATC PLAYBACK



New products 2010 – 2011

LUCIAD EARTH ENTERPRISE

- Manage huge data sets
 - static, dynamic vector, raster, matrix
- Intelligent data fusion
- Create situational understanding

LUCIAD LIGHTSPEED"

- Technology shift
 - in support of Graphics Intensive Applications
- Benefit from advances in graphics hardware



LUCIAD EARTH[™] Enterprise

Massive amounts of dynamic data – managed, fused, served

Massive amounts of data

 High performance flexible access to virtually unlimited spatial datasets at any resolution – tile based architecture

Dynamic

- Makes available new data right away
- UAV Imagery, Surveillance data, ...

Managed, fused, served

- Intuitive data management
- High performance server
- Flexible data fusion engine
- Scalable from strategic level theatre to individual field units
- Multiple data sources multiple clients







Expertise and Strenghts in ATM

