# AIR TRANSPORTATION INFORMATION EXCHANGE CONFERENCE INTEGRATED AI

Minh Dao ATISpace Inc August 26 201





# AI DATA INTEGRATION -

#### AIXM SAA & SUA Schedules

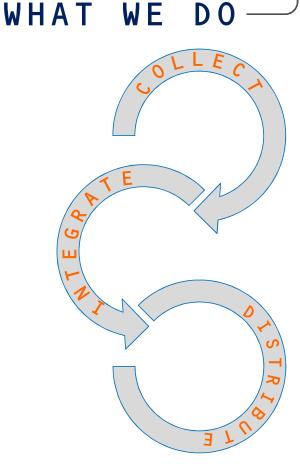




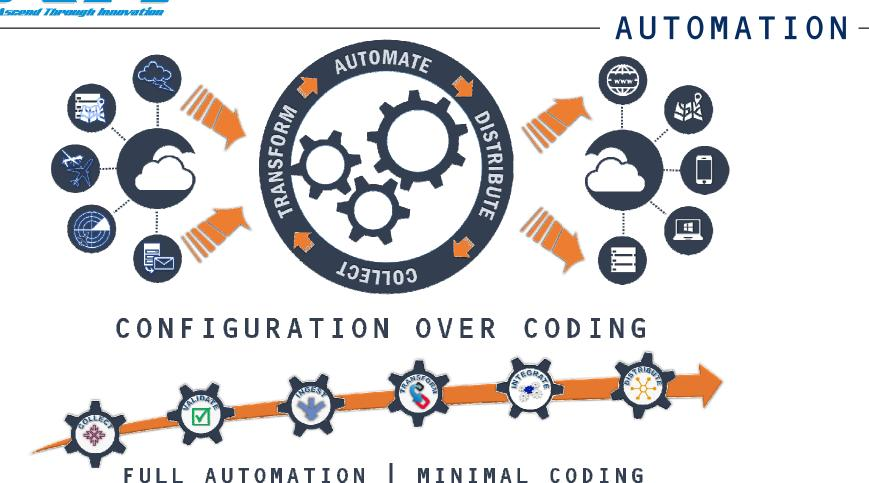
#### AI Integrator...

Our Specialties...

- ✓ EA & System Engineering
- ✓ Rapid AI Development & Prototype
- ✓ Flight Planning DOMESTIC & ICAO
- ✓ Route Of Flight Briefing 7110.10
- ✓ Digital & Graphical NOTAMs
- ✓ Aviation & Audio Weather
- ✓ Flight Services & MBO Support
- ✓ NOAA, WMSCR, NWS & AFWA Integration
- ✓ SOA, CLOUD & OGC Services



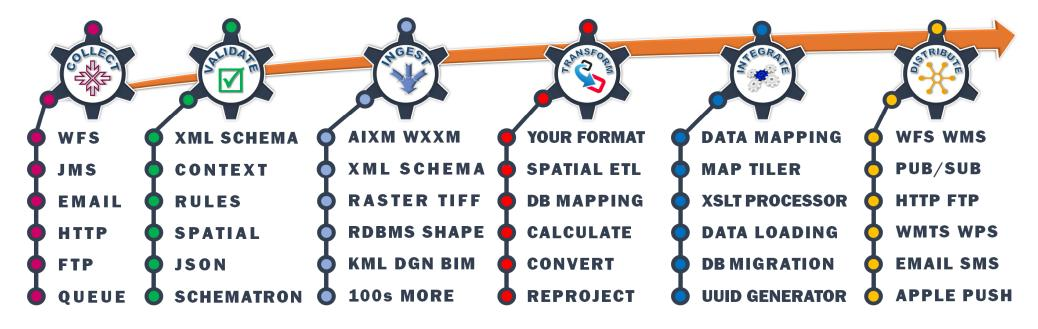






# YOUR DATA $\rightarrow$ YOUR WAY -

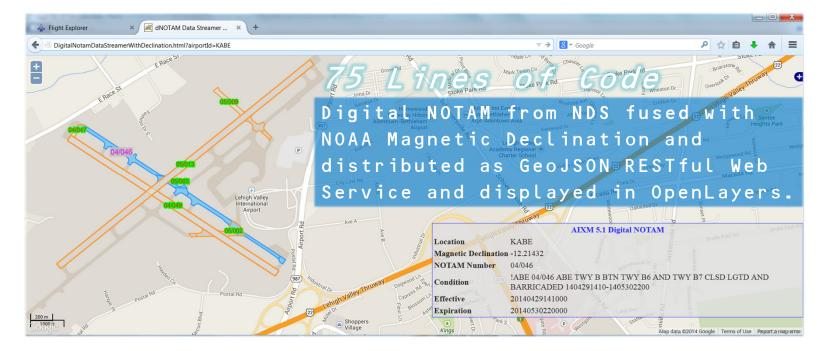
From collection to distribution... Configure > Deploy





#### DIGITAL NOTAMS & MAG VARS-

#### RESTful Services > Cloud Enabled > Minimal Coding!



www.atispace.com

6



### SHARED SITUATIONAL AWARENESS -





Flig	ht Explorer	All south a second	+															X
		dweather.com								▼ Gooale			۵	~	Ê		*	=
										Google			~	ы		<u> </u>	n	_
KNOW BEFOR	E YOU GO → V	VWW.PILOTSAND	WEATHER.CO	М						/2014 17	:06:52	2 (Z)						^
3-D WX-TFR-SUA   2-D WX Data   Fit Plan & WX Brief   News & Publications   Admin   Guides   Logout																		
		TAM BRIEFING &																1
Aircraft IE		re Destination	Alternate TEB	Route Of F	light ED V229 PANZE	VALCAM	DN			Speed 340	Altit 240	tude	Brief X	Search	Clear			
1111234	KIC	LOA		VIJI GAR	LD V225 FANZL	V44 CAM	RN .		_	340	240		~	~	Kese	<u> </u>		
REQUES	ST GENER	ATED: SAT N	1AY 31 1	7:05:34 2	2014 [Your	REQUE	sт тоок	0.26s]-										1
Aircraft ID		ept Dest	Route							Distar			ETE			tion		
TTT1234 Flight Sin		IC LGA	V157 G		PANZE V44 CAM Severe Weath		FRs	M	eather C	269.5 harts (demo)		Veather	0:47: Camera		Lavigatio	<u>ILE   SA</u> n Info	VE.	
00	Coorle	Coogle ERRTH	VIEW	Charts		AY I		AY	ROUTE-OV	ERLAY		WIEW WX 0			Nav			
ENROU		/G	<u>GMET   WS</u>	ET   AIRME	T   <u>SYNOPSIS</u>	S   <u>META</u>	RIVAIE	A   TAE	EB II	ER   NOTAI	MIALL				FILT 72/372 N	e <b>r s</b> — Iotams		
		A A		~		٨		0:0					Unche	eck to	Filter	10174113		
Depart		Critical 祒	Field Condi	tion 🥗 Me	en & Equiptment	A Warn	ing 🍐 Cra		ower Ligh	1t? :   25     Filte	rod:10	- I II	-	DC - G				
	TAXIWAY	IRIC 04/020 RIC			WY 16/34 AND TW	VY L, TWY I	M BTN APCH I					1	-	DC - C DC - A				
	RUNWAY	LGTD AND BAR IRIC 05/061 RIC			I INT TWY L AND T	WY H 140	5221734-140	7252100					_	enter N				
	TAXIWAY	IRIC 05/077 RIC TWY C BTN TWY L AND RWY 2/20, TWY L BTN TWY C AND TWY E CLSD LGTD AND BARRICADED								Tower Light								
	TAXIWAY	1406022100-1406032100 IRIC 11/010 RIC TWY M1 CLSD 1311070235-PERM								Pointer NOTAM								
	TAXIWAY	INC THOTO RE TWY HT CL3D 15TTO 0233-PENM INC 04/029 RIC TWY L BTN RWY 7/25 AND APCH END RWY 34 CLSD TO ACFT WINGSPAN MORE THAN 79FT								Airspace								
		1404141143-1407252100							Military Procedure									
	TAXIWAY	IRIC 05/072 RIC TWY C BTN TWY L AND RWY 2/20, TWY L BTN TWY C AND TWY E CLSD TO AIR CARRIERS 1405311400-1405311500								_		Obstruct	tions					
	TAXIWAY	IRIC 04/019 RIC TWY M3 CLSD 1404071330-PERM								Enroute Obstructions Enroute Services								
	RUNWAY	IRIC 04/017 RIC RWY 16/34 CLSD EXC TAXI AER 16 1404071330-1407252100							Enroute Navaids									
	TAXIWAY	IRIC 05/073 RIC	TWY C BTN	RWY 16/34 A	ND RWY 2/20 WOF	RK IN PROC	GRESS GRAS	S CUTTING	ADJ 1405	311400-1405	311500					nications		
	TAXIWAY	IRIC 05/074 RIC	TWY ALL W	ORK IN PROC	RESS SURFACE M	AINTENAN	ICE ADJ WES	T OF RWY 2	/20 1405	311200-14053	311700				Non Crit	ical vement A	10.20	
		IRIC 05/078 RIC											COLUMN TWO IS NOT			Remo		
	RUNWA				<b>a</b> 407200	Nor	m	<u>_</u> +	-			4	File d	R Poi	Ig I			
A	RUNWAY	TI C C	Чr	au	e.d407200	συ	me	5ι		- d		u_	24	C		J.	🖉 🌶	2
		arde, 04/010 Rit	ACT 34 AL	FOOT OF SER	1404071000	-14070620												
	RUNWA	LINC OT OT	ht		l an	n"T	ng	a	no	a B	r	16	e †		n			
A	RUNWAY	IRIC 01/009 RIC	RWY 16 VAS	SI OUT OF SEI	VICE 1401100200	5-1408012	359											
•					111													P.

#### INTEGRATED BRIEFING -

✓ Route of Flight Briefing
✓ Pilot's Bill of Rights NOTAMs
✓ Route Overlay on everything
✓ NAV Charts & Publications
✓ NAV Log & Weather Cameras
✓ SA TAF FA UA FB WA WST WW
✓ Weather Charts
✓ Balloon Briefing w/ RUC winds
✓ Moving Charts W/ TFRs
✓ SUA, TFR, WA WST
✓ Google Earth Briefing
✓ Flight Simulation/Tour



### DEFENSE AI PORTAL (DAIP) -

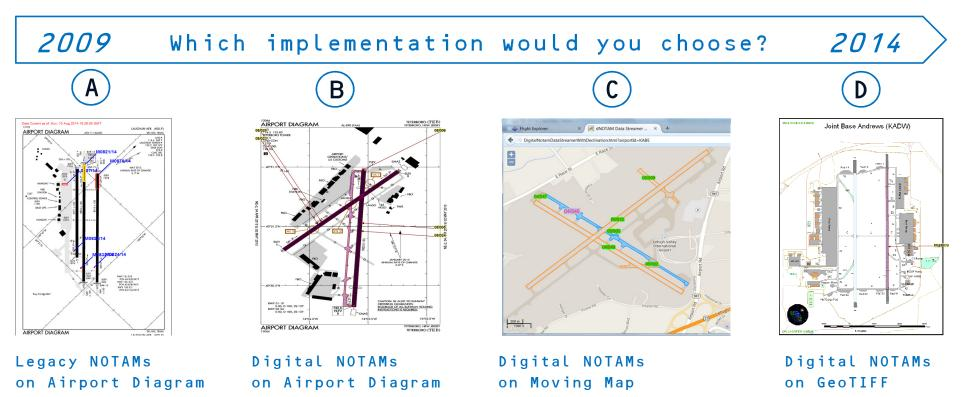
#### First System to use NDS Digital NOTAM over SWIM\*

	MENT OF DEFENSE	*		-the	A.
			Home	Defense News	About DAIP
CiLogin	Search NOTAMs by Route of F	Flight			0 3
Email Password Carlor Control	FLIGHT INFORMATION Departure * Destination * Alternates Route	RIC JFK LGA V157 GARED V229 PANZE	\$		
European Birdtams	Radius Runway Length (Feet) Runway Width (Feet) Airport Type	10 Nautical Miles   3500   120   All	~		
North Atlantic Track		Q View NOTAMs OClear			

- ✓ Route of Flight Briefing
- ✓ Pilot's Bill of Rights NOTAMs
- ✓ Graphical NOTAMs
- ✓ TAFs and METARs
- ✓ BIRDTAMs
- ✓ Automated NASR & DAFIF Updates



## GRAPHICAL NOTAM-





#### CONTACT INFO-

Minh Dao Minh.Dao@atispace.com www.atispace.com 240.308.3000

www.atispace.com

11